# ORDINANCE NO. 586

AN ORDINANCE OF THE CITY OF MESQUITE, TEXAS LEVYING ASSESSMENTS AGAINST THE VARIOUS PERSONS AND THEIR PROPERTY FOR THE PAYMENT OF A PART OF THE COST OF IMPROVING AND PAVING PORTIONS OF THE FOLLOWING STREET AND HIGHWAY IN THE CITY OF MESQUITE, TEXAS, TO-WIT: ROSABELLE DRIVE FROM GUS THOMASSON ROAD TO A POINT 577 FEET WEST OF GUS THOMASSON ROAD; PROVIDING FOR THE TIME WHEN SUCH ASSESSMENTS BECOME DUE AND PAYABLE, THE RATE OF INTEREST, AND FIXING A LIEN AND CHARGE AGAINST SAID PROPERTY AND MAKING SAID CHARGE A PERSONAL LIABILITY OF THE PROPERTY OWNERS OWNING PROPERTY ABUTTING ON SAID STREET AND HIGHWAY, AND PROVIDING FOR THE COLLECTION THEREOF; AND DECLARING AN EMERGENCY.


WHEREAS, heretofore a resolution was duly adopted by the City Council ordering the improvements of said street by excavating or filling so as to bring the same to grade; by paving with 6-inch thick 3,000 P.S.I. reinforced concrete pavement; with 6-inch height roll-type integral curbs; and 6-inch thick reinforced concrete driveway approaches where specified, so that the roadway width shall be 37 feet from back of durbline to back of curbline; and by constructing all necessary drains, sewers and culverts where specified. Any existing curbs and gutters in place, meeting these specifications, or which can be utilized, shall be left in place, if any, and corresponding credits to the property owners shall be allowed on the assessments; and

WHEREAS, pursuant to said resolution, specifications were prepared for said work by the Director of Public Works, filed with said Council, examined, approved, and adopted by it, all as required by applicable law; and

WHEREAS, thereafter in compliance with the law, the Director of Public Works prepared his statements or lists showing the names of property owners upon said street and highway, the description of their property, the total cost of the said improvements, the cost thereof per front foot and the cost of each property owner, said statements possessing all the other requisites required by law; and

WHEREAS, thereafter the said statements were filed with theCity Council and by them examined and approved and a resolution was passed by said Council determining the necessity of making an assessment for part of the cost of said pavement against property owners and their property, and fixing a time and providing for a hearing to such property owners, their agents or attorneys, all in accordance with the terms of applicable law, at which hearing said owners were to be heard as to the benefits of said improvements to their property, as to any error or invalidity in said proceedings or to any matter or thing connected with the said improvements; and





WHEREAS, the said resolution in connection with the improvement of said street and highway was duly adopted in compliance with the law on the 1st day of March, 1965; and

WHEREAS, thereafter, in accordance with the terms of the law, the City Secretary of the City of Mesquite gave notice to the proper owners on said street and highway, their agents and attorneys, of said hearing, by publishing a copy of said resolution three times in the TEXAS MESQUITER, a weekly paper of general circulation in the Ci of Mesquite ten days prior to the day set for the hearing, to-wit, the 5th day of April, 1965; and the City Secretary also gave notice said hearing by posting letters containing the same to the property owners, their agents and attorneys, ten days before the said hearing provided, however, that any failure of the property owners to receive said notices shall not invalidate those proceedings; and

WHEREAS, said hearing was had at the time and place mentioned in said resolution and notice, to-wit, on the 5th day of April, 1965 at 3:00 o'clock p.m. at the Council Chamber in the City Hall of the City of Mesquite, Texas, which hearing was continued from day to day, and time to time, until the \_\_5 \_\_\_ day of \_\_\_ April\_\_\_, 1965, and was then closed; and

WHEREAS, at said hearing, all desiring to contest the said assessments, correct the same, or in any manner to be heard concernithe benefits thereof, or in any other matter, were heard, and error and all matters of error or mistake or inequalities or other matters requiring rectification which were called to the attention of the Council were rectified and corrected;

NOW THEREFORE, BE IT ORDAINED BY THE CITY COUNCIL OF THE CITY OF MESQUITE, TEXAS:

SECTION 1. That the action of the City Council closing the hearing and overruling the protests at the public hearing on the 5 day of April , 1965, in these proceedings is hereby ratificand confirmed by this ordinance; that the City Council, from the evidence, finds that the assessments herein levied should be made an levied against the respective parcels of property abutting upon the street and highway hereinbelow mentioned and against the owners there and that such assessments and charges are right and proper, and are substantially in proportion to the benefits to the respective parcel of property by means of the improvement in the unit or district for which such assessments are levied, and establish substantial justice and equality and uniformity among the respective owners of the respective properties and among all parties concerned, considering the benefits received and burdens imposed, and further finds that



in each case the abutting property assessed is specially benefited in enhanced value to the said properties by means of the said improvements in the unit or district upon which the particular property abuts, and for which assessment is levied and charge made, in a sum in excess of the said assessment and charge made against the same by this ordinance, and further finds that the apportionment of the cost of the improvements is in accordance with the law in force in this City and the proceedings of the City heretofore had with reference to said improvements and is in all respects valid and regular.

SECTION 2. There shall be and is hereby levied and assessed against the parcels of property hereinbelow mentioned and against the real and true owners thereof (whether such owners be correctly named herein or not), the sums of money below mentioned and itemized shown opposite the description of the respective parcels of property, and the several amounts assessed against the same, and the owners thereof, as far as such owners are known, being as follows:





LOCATION OF IMPROVEMENTS

FRONT FOOTAGE AMOUNT OF
ASSESSMENT

James F. Riggs and Joey M. Pirrung

Rosabelle Drive

239.45 ft.

\$ 3,625.40

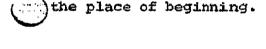
### PROPERTY DESCRIPTION

Being Tract 2 situated in Block 22 of El Rosa Addition, an addition to the City of Mesquite, Dallas County, Texas, as recorded in Volume 39, Page 83, Map Records, Dallas County, Texas, and being more particularly described as follows:

BEGINNING at the Southwest corner of the intersection of Rosabelle Drive and Gus Thomasson Road, said point being the Northeast corner of said Block 22 of El Rosa Addition;

THENCE Westerly along the South R.O.W. line of Rosabelle Drive 239.45 feet to point for corner;

THENCE South 0° West a distance of 350 feet, more or less, to a point for corner in the North R.O.W. line of Village Drive; THENCE Easterly along the North R.O.W. line of Village Drive to a point for corner in the West R.O.W. line of Gus Thomasson Road; THENCE Northerly along the West R.O.W. line of Gus Thomasson Road to





LOCATION OF IMPROVEMENTS

FRONT FOOTAGE AMOUNT OF ASSESSMENT

James F. Riggs

Rosabelle Drive

361.28 ft.

\$ 5,151.49

### PROPERTY DESCRIPTION

Being a tract of land situated in Block 22 of El Rosa Addition, an addition to the City of Mesquite, Dallas County, Texas, as recorded in Volume 39, Page 83, deeded to James F. Riggs and being more fully described as follows:

BEGINNING at a point in the South R.O.W. line of Rosabelle Drive, said point being the Northwest corner of Tract 2 of said Block 22 of El Rosa Addition and being 239.45 feet West of the West R.O.W. line of Gus Thomasson Road;

THENCE Westerly along the South R.O.W. line of Gus Thomasson Road a distance of 361.28 feet to point for corner, said point being the Northeast corner of Tract 5 of said Block 22 of El Rosa Addition; THENCE Southerly along the East line of said Tract 5 to a point for corner in the North R.O.W. line of Village Drive; THENCE Easterly along the North R.O.W. line of Village Drive to point for corner in the West line of Tract 2 of El Rosa Addition; THENCE Northerly along the West line of said Tract 2 to the place of beginning.



LOCATION OF IMPROVEMENTS

FRONT FOOTAGE

AMOUNT OF ASSESSMENT

George A. Boyce

Rosabelle Drive

190.0 ft.

\$ 2,328.22

LALES SECTION AND ASSESSMENT OF THE PARTY OF

# PROPERTY DESCRIPTION

Being a ,79 acre tract of land situated in the M. L. Swing Survey, Abstract #1397, City of Mesquite, Dallas County, Texas, deeded to George A. Boyce by deed dated 6-22-56, recorded Dallas County, Texas, Deed Records and being more fully described as follows:

BEGINNING at the Northwest corner of the intersection of Rosabelle Drive and Gus Thomasson Road;
THENCE Westerly along the North R.O.W. line of Rosabelle Drive a distance of 190 feet to point for corner;
THENCE Northerly a distance of 157.45 feet;
THENCE Easterly a distance of 162 feet to a point in the West R.O.W. line of Gus Thomasson Road;
THENCE Southerly along the West R.O.W. line of Gus Thomasson Road to the place of beginning.





LOCATION OF IMPROVEMENTS

FRONT FOOTAGE Amount of Assessment

R. S. Bentley

Rosabelle Drive

364.66 ft.

\$4,262.88

### PROPERTY DESCRIPTION

Being a 6.05 acre tract of land situated in the M. L. Swing Survey, Abstract #1397, City of Mesquite, Dallas County, Texas, deeded to R. S. Bentley, and being more fully described as follows:

BEGINNING at a point in the North R.O.W. line of Rosabelle Drive, said point being the Southwest corner of a .79 acre tract owned by George A. Boyce and said point also being 190 feet West of the West R.O.W. line of Gus Thomasson Road;

THENCE Westerly along the North R.O.W. line of Rosabelle Drive to the East line of a 2.837 acre tract of land owned by the City of Mesquite;

THENCE Northerly along the said East line of the City of Mesquite tract a distance of 428.70 feet to point for corner, said point being the South line of Hillview Addition;

THENCE Easterly along the South line of Hillview Addition 250 feet to point for corner;

THENCE Southerly 105 feet to point for corner;

THENCE Easterly 370 feet to a point for corner in the West R.O.W. line of Gus Thomasson Road;

THENCE Southerly along the West R.O.W. line of Gus Thomasson Road 196 feet to point for corner, said point being the Northeast corner of the said George A. Boyce tract;

THENCE Westerly and Southerly around the George A. Boyce tract to the place of beginning.

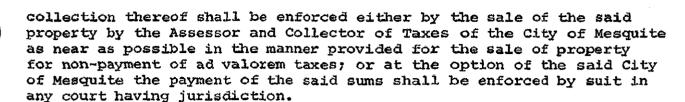
SECTION 3. Where more than one person, firm or corporation owns an interest in any property above described, each said person, firm or corporation shall be personally liable only for its, his or her pro rata of the total assessment against such property in proportion as its, his or her respective interest bears to the total ownership of such property, and its, his or her respective interest in such property may be released from the assessment lien upon payment of such proportionate sum.

SECTION 4. The several sums above mentioned and assessed against the said parcels of property and the owners thereof, and interest thereon at the rate of six per centum (6%) per annum, together with reasonable attorney's fees and costs of collection, if incurred, are hereby declared to be and are made a lien upon the respective parcels of property against which the same are assessed, and a personal liability and charge against the real and true owners of such property, whether such owners be named herein or not, and the said liens shall be and constitute the first enforceable lien and claim against the property on which such assessments are levied and shall be a first and paramount lien thereon, superior to all other liens and claims except State, County, School District and City ad valorem taxes.

The sums so assessed against the abutting property and the owners thereof shall be and become due and payable as follows, to-wit: sixty (60) equal installments, the first payment on or before thirty (30) days from the completion and acceptance of the improvements in the unit or district upon which the property abuts, and one (1) payment each month thereafter until the total amount is paid; deferred payments shall bear interest from the date of such completion and acceptance at the rate of six per centum (6%) per annum, payable monthly with each installment, so that upon the completion and acceptance of the improvements in a particular unit or district, assessments against such completed and accepted unit or district shall be and become due and payable in such installments, and with interest from the date of such completion and acceptance. Provided, however, that any owner shall have the right to pay the entire assessment, or any installment thereof, before maturity by payment of principal and accrued interest, and further provided that, if default shall be made in the payment of any installment of principal or interest promptly as the same matures, then the entire amount of the assessment upon which such default is made shall, at the option of the said City of Mesquite, or its assigns, be and become immediately due and payable, and shall be collectible, together with reasonable attorney's fees and costs of collection, if incurred.



Section 5. That if default be made in the payment of any of the said sums hereby assessed against said property owners and their property,



SECTION 6. That for the purpose of evidencing the several sums payable by said property owners and the time and terms of payment, and to aid in the enforcement thereof, assignable certificates shall be issued by the City of Mesquite upon the completion and acceptance of the said work of improvement, which shall be executed by the Mayor, signing the same or by his facsimile signature impressed thereon, attested by the City Secretary, under the impress of the corporate seal, and shall be payable to the City of Mesquite or its assigns, which certificate shall declare the said amounts and the time and terms of payment thereof, and the said rate of interest payable thereof, and shall contain the name of the owner and the description of his property by Lot or Block Number of front feet thereof, or such description as may otherwise identify the same be reference to any other fact, and if said property shall be owned by an estate, then the description thereof as so owned shall be sufficient.

And the said certificates shall further provide that if default shall be made in the payment of any installment of principal or interest thereon, when due then at the option of the said City of Mesquite being the owners and holder thereof, the whole of the said assessment shall at once become due and payable and shall be collectible with reasonable attorney's fees and costs if incurred.

And the said certificates shall further set forth and evidence the said personal liability of the owner and the lien upon his premises, and shall provide that if default shall be made in the payment thereof, the same may be enforced either by sale of the property by the Tax Assessor and Collector of the City of Mesquite, as above recited, or by suit in any court having jurisdiction.

And the said certificates shall further recite that the proceedings with reference to making said improvements have been regularly had in compliance with the terms of the applicable law, and that all pre-requisites to the fixing of the lien and claims of personal liability evidenced by such certificates have been performed, which recitals shall be evidence of the facts so recited and no further proof thereof shall be required.

That the said certificates shall also provide the amounts payable thereunder shall be paid to the Assessor and Collector of Taxes of the

City of Mesquite, who shall credit said payments upon the said certificates, and shall immediately deposit the amounts so collected with the City Treasurer of the City of Mesquite, to be kept and held by him in a special fund, and which payments shall be by the Treasurer paid to the said City of Mesquite or other holder of the said certificates, on presentation thereof to him, duly credited by Assessor and Collector of Taxes, the said credit by said Assessor and Collector of Taxes, being the Treasurer's Warranty for making such payment and the said City of Mesquite or other holder of said certificate, shall deliver receipt in writing to said Treasurer when paid in full, together with all costs of collection.

And the said certificates shall further provide that the City of Mesquite shall exercise all legal power, when requested to do so by the holder of said certificate, to aid in the collection thereof; but the City of Mesquite shall in no wise be liable to the holder of said certificates or for any costs or expense in the premises, or for any failure of the said City Council or any of its officers in connection therewith.

Full power to make and levy reassessments, and to correct mistakes, errors, invalidaties or irregularities, either in the assessments or in the certificates issued in evidence thereof, is in accordance with the law in force in this City, vested in the City.

SECTION 7. All assessments levied are a personal liability and charge against the real and true owners of the premises described, notwithstanding such owners may not be named, or may be incorrectly named.

SECTION 8. The assessments herein levied are made and levied under and by virtue of the terms, powers and provisions of an Act passed at the First called Session of the Fortieth Legislature of the State of Texas, known as Chapter 106 of the Acts of said Session, with amendments thereto, now shown as Article 1105b of Vernon's Texas Civil Statutes, which said law has been adopted as an alternative method for the construction of street and alley improvements in the City of Mesquite, Texas, and Section 12 of Article III of the Charter of the City of Mesquite:

Section 12. The act by the Legislature of the State of Texas in 1927 and shown as Chapter 106, Acts of the First Called Session of the Fortieth Legislature, together with all amendments thereof, said Act with amendments being shown as Article 1105b, Vernon's Annotated Revised Civil Statutes of the State of Texas, is hereby embraced in and made a part of this Charter.



